August 2020 / Email

#### MFFTING UPDATE

There was no August 2020 meeting. However, below are the updates for August along with a couple notes on community efforts and resources.

#### Neighborhood Association Business Updates

Treasurer's Report as of July 31, 2020 can be found on our site here.

You can find the **crime and Safety reports** from Officer Slade and WashU Medical Center (attached).

#### Neighborhood Improvement Specialist Update

- Please complete the census form. It takes only a few minutes and funding for the next 10 years is based on the population counts. Let's get what our neighborhood is due!
- Beautify your property and support Brightside St. Louis by <u>ordering some</u> <u>spring flower bulbs</u>.
- If you have time, please participate in the FPSE Virtual Walk Audit on Friday, August 28. (attached)

#### Ongoing Updates/Feedback

Forest Park Southeast Development Process: The board has been in ongoing discussions about the development process, the NA's future role, and communication requests with the FPSE development committee. We would like to hear your feedback on the current process-to-date, how we can continue to increase awareness, and support the neighborhood's long-term goals of responsible development.

**Drury:** We invited the folks from Drury to come to the August meeting, but they declined to attend until they have an update due to a hold on all projects and development nationwide. If you have any specific questions, we would be happy to pass them along. In the meantime, <a href="here's a recent article that dives a little bit deeper into Drury's history in the neighborhood">here's a recent article that dives a little bit deeper into Drury's history in the neighborhood</a>.

#### **Announcements**



**National Night Out:** We will make a judgement call closer to the date, but would like you to save the date for this year's National Night Out - October 10, 2020.

Tamm Avenue Playground: Forest Park Forever is requesting feedback from community members, businesses, and organizations regarding what play equipment, features, and amenities they would like to see in the new Tamm Ave. playground. You may attend meetings 9/10 or 9/12 or submit your feedback electronically by filling out the survey @ <a href="mailto:forestparkforever.org/tammplayground">forestparkforever.org/tammplayground</a>. See the flyer for additional details (attached)

September Neighborhood Clean Up: Join your neighbors in a neighborhood-wide clean up! We're hosting a neighborhood clean up event on Sunday, September 13th at 10am. Meet at the N&M Mart, located at 4201 Manchester Ave.Trash bags and water will be provided, and limited amount of gloves will be handed out. Volunteers will be spaced out for safe social distancing. Let us know if you'll be there by responding to our <a href="Facebook Event">Facebook Event</a> (or you can just show up).

We'll resume our meeting September 15 @ 6:45 via Zoom. Meetings can be accessed via the web here, <a href="https://us02web.zoom.us/j/82327393670">https://us02web.zoom.us/j/82327393670</a> or by phone: 13126266799,,82327393670#

#### FOREST PARK SOUTHEAST EVENTS:

Events in The Grove: calendar.thegrovestl.com

#### ADDITIONAL FOREST PARK SOUTHEAST ORGANIZATIONAL MEETINGS:

Grove CID : 2nd Monday of every month @ 11:00AM at the PCD Office
FPSE Dev. Committee: 4th Tuesday of the month @ 5:30PM at the PCD Office
FPSE Inf. Committee: 3rd Monday of the month @ 6:00PM at the PCD Office

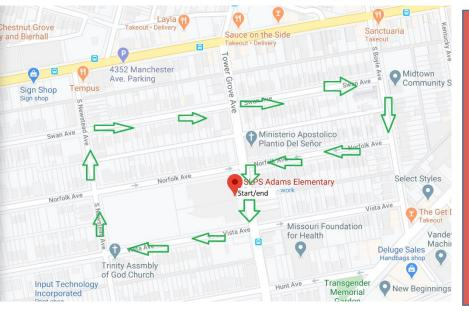


### Join us for a Virtual Walk Audit in Forest Park Southeast!

#### **Start and end at SLPS Adams Elementary**

(1311 Tower Grove Ave., St. Louis, MO 63110)

1.Start at SLPS Adams Elementary head south on Tower Grove Ave. 2. Right on Vista Ave. towards S. Newstead Ave. 3. Right S. Newstead Ave. towards Swan Ave. 4. Right on Swan Ave. towards S. Boyle Ave. 5. Right on S. Boyle Ave. heading to Norfolk Ave. 6. Right on Norfolk Ave. to Tower Grove Ave. 6. Left on Tower Grove Ave. back to SLPS Adams Elementary.



Walk audit is self-directed and self-scheduled.

Track feedback and pictures on your smartphone or tablet using the app.

Complete your virtual walk audit with feedback on app, by Friday, August 28<sup>th</sup>, 2020.

The app itself can be found at <a href="https://arcg.is/mjDzH">https://arcg.is/mjDzH</a> or it is also accessible by scanning this QR Code with the camera on your phone.



Healthy Schools
Healthy Communities
LET'S BUILD A HEALTHIER FUTURE





**BJC** HealthCare





### Be Part of Envisioning THE NEXT Tamm Avenue Playground

Inviting all community members to share feedback on a reimagined Tamm Avenue Playground in Forest Park.

**Location:** Tamm Avenue Playground Oakland Ave. at Graham St.

Under the oak tree near the restroom building

- ★ THURSDAY, SEPTEMBER 10, 2020 4 p.m. to 7 p.m.
- SATURDAY, SEPTEMBER 12, 2020 9 a.m. to Noon

# USE CAMERA APP TO SCAN TO TURTLE PLAYGROUND OAKLAND AVE The Pat Connolly Tavern Taveout

This project is being

donations to Forest

Park Forever as well as

by the City of St. Louis.

funded by private

#### Sessions will be held outdoors to ensure the safety and well-being of all participants

- Masks/face coverings required for anyone age 9 and up
- Six foot social distancing will be required
- All supplies will be sanitized and hand sanitizer will be available
- · Sessions will take place under the tree canopy to provide shade
- If weather is inclement, please visit the website link below for status of the sessions

#### Can't attend?

Community members who cannot attend the engagement sessions, or who wish to provide their feedback remotely, should visit: **forestparkforever.org/TammPlayground** 





The survey and feedback form will be active through Sunday, Sept. 20, 2020.

### Forest Park Southeast, Botanical Heights, Central West End, Medical Campus

Monthly Crime Report: July 2020
Washington University Medical
Center

### Forest Park Southeast: Summary Notes

#### 20 total crimes in July 2020

- -33% change compared to July 2019 (30 total crimes)
- 5 crime(s) against persons in July 2020
  - 25% change compared to July 2019 (4 crimes against persons)

#### 155 total crimes in 2020

- 6% change compared to this time in 2019 (146 total crimes)
- 30 crime(s) against persons in 2020
  - 15% change compared to this time in 2019 (26 crimes against persons)

## Forest Park Southeast: Year to Year Comparison

2019													
Part 1 Crimes	Jan	Feb	Mar	Apr	May	Jun	Jul	Aug	Sep	Oct	Nov	Dec	Total
Aggravated Assault	0	3	1	2	2	4	2	0	2	5	0	5	26
Arson	0	0	1	0	0	1	0	0	0	0	0	0	2
Burgalry	0	0	1	1	0	0	3	1	4	8	3	1	22
Homicide	0	0	0	0	0	0	0	0	1	0	0	0	1
Larceny	7	10	15	12	9	21	17	19	24	35	17	32	218
Motor Vehicle Theft	3	6	1	2	0	4	6	1	8	3	3	0	37
Robbery	1	0	1	1	2	5	2	1	2	3	1	2	21
Total	11	19	20	18	13	35	30	22	41	54	24	40	327

2020								
Part 1 Crimes	Jan	Feb	Mar	Apr	May	Jun	Jul	Total
Aggravated Assault	1	5	3	0	0	6	5	20
Arson	0	0	0	0	0	0	0	0
Burgalry	3	1	4	1	0	0	4	13
Homicide	0	0	0	0	0	0	0	0
Larceny	25	15	14	10	8	12	6	90
Motor Vehicle Theft	2	5	2	3	3	2	5	22
Robbery	1	6	1	0	2	0	0	10
Total	32	32	24	14	13	20	20	155

### Forest Park Southeast: Summary Tables

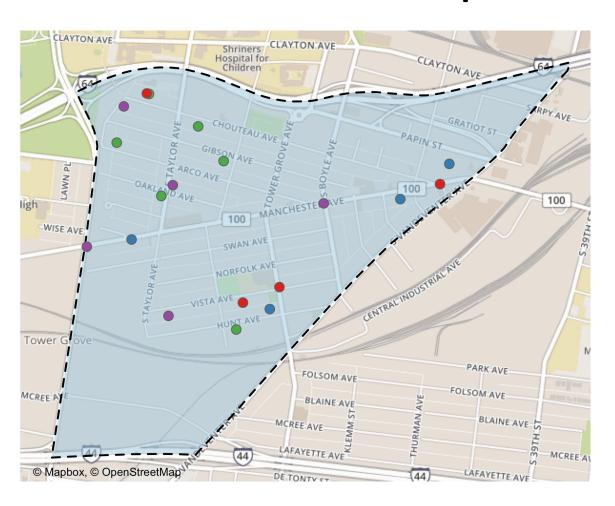
Day of the Week	Number of Crimes
Sun	2
Mon	2
Tue	2
Wed	2
Thu	0
Fri	7
Sat	5
Total	20

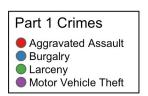
Part 1 Crimes	Number of Crimes
Aggravated Assault	5
Burgalry	4
Larceny	6
Motor Vehicle Theft	5
Total	20

Crimes Against Persons	Number of Crimes
FALSE	15
TRUE	5
Total	20

Time of Day	Number of Crimes
Day	11
Night	9
Total	20

## Forest Park Southeast: Total Crime Map





### **Botanical Heights: Summary Notes**

#### 6 total crimes in July 2020

- -40% change compared to July 2019 (10 total crimes)
- 1 crime(s) against persons in July 2020
  - Infinite change compared to July 2019 (0 crimes against persons)

#### 33 total crimes in 2020

- -33% change compared to this time in 2019 (49 total crimes)
- 6 crime(s) against persons in 2020
  - -25% change compared to this time in 2019 (8 crimes against persons)

## Botanical Heights: Year to Year Comparison

2019					•								
Part 1 Crimes	Jan	Feb	Mar	Apr	May	Jun	Jul	Aug	Sep	Oct	Nov	Dec	Total
Aggravated Assault	0	0	0	0	4	0	0	1	0	0	2	1	8
Arson	0	0	0	0	0	0	0	0	0	0	0	0	0
Burgalry	2	0	0	2	0	0	1	1	3	0	1	2	12
Homicide	0	0	0	0	0	0	0	0	0	0	0	0	0
Larceny	2	3	6	3	3	3	9	1	5	4	3	5	47
Motor Vehicle Theft	1	1	3	0	1	1	0	1	0	1	1	2	12
Robbery	0	2	0	0	1	1	0	0	0	3	0	1	8
Total	5	6	9	5	9	5	10	4	8	8	7	11	87

2020								
Part 1 Crimes	Jan	Feb	Mar	Apr	May	Jun	Jul	Total
Aggravated Assault	1	0	0	1	0	1	1	4
Arson	0	0	0	0	0	0	0	0
Burgalry	1	0	1	0	0	0	2	4
Homicide	1	0	0	0	0	0	0	1
Larceny	2	6	2	2	3	1	3	19
Motor Vehicle Theft	0	0	0	0	2	1	0	3
Robbery	1	0	1	0	0	0	0	2
Total	6	6	4	3	5	3	6	33

### Botanical Heights: Summary Tables

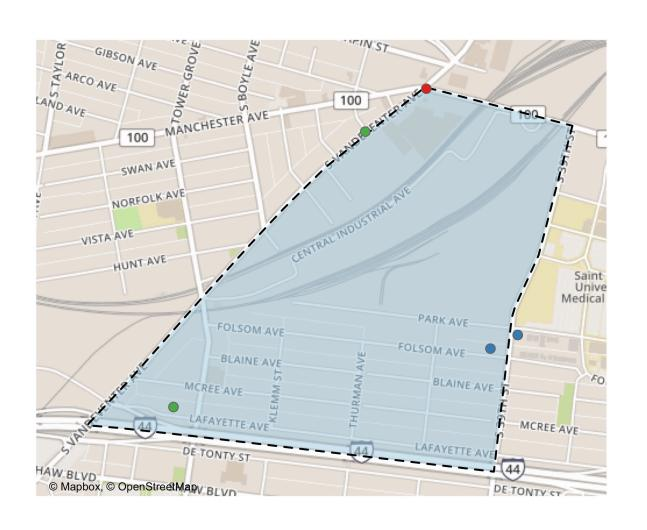
Day of the Week	Number of Crimes
Sun	1
Mon	2
Tue	2
Wed	0
Thu	0
Fri	0
Sat	1
Total	6

Part 1 Crimes	Number of Crimes
Aggravated Assault	1
Burgalry	2
Larceny	3
Total	6

Crimes Against Persons	Number of Crimes
FALSE	5
TRUE	1
Total	6

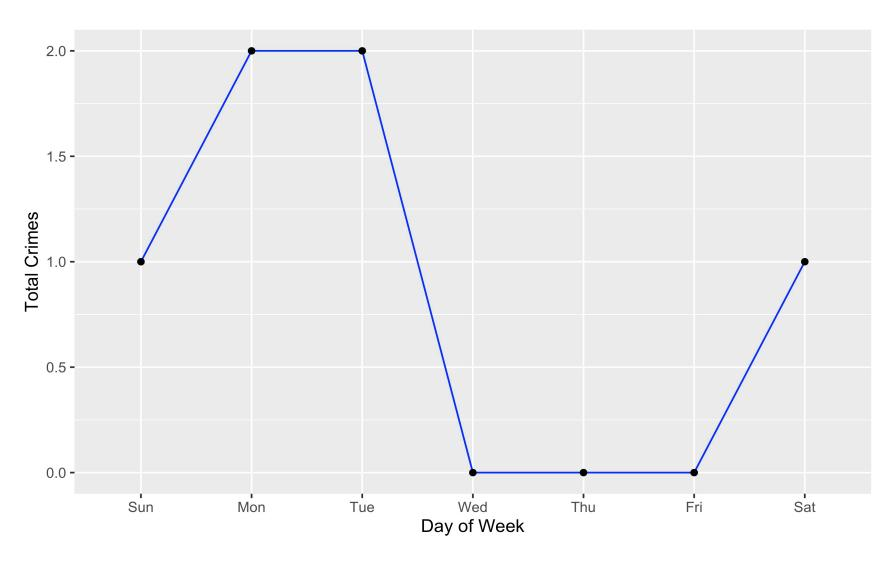
Time of Day	Number of Crimes
Day	5
Night	1
Total	6

### Botanical Heights: Total Crime Map

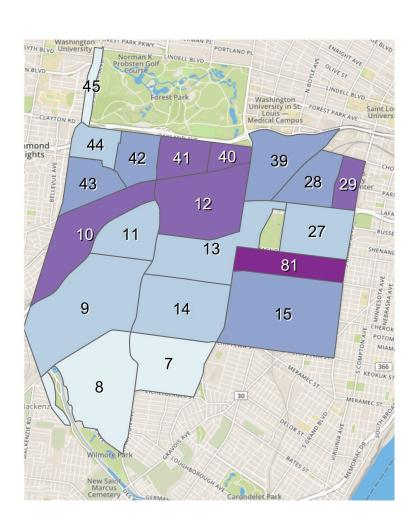


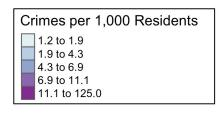


### Botanical Heights: Crime by Days of the Week



#### District 2: Crime Rates Map





### District 2: Density Map Explanation

There are 23 neighborhoods in District 2. The South Hampton neighborhood is split between District 2 and District 1.

- The minimum number of crimes in one neighborhood was 1 (Tower Grove Park)
- The maximum number of crimes in one neighborhood was 65 (Tower Grove South)
- The mean number of crimes in one neighborhood was 15.45
- The minimum rate of crimes in one neighborhood was 1.16 (Southampton)
- The maximum rate of crimes in one neighborhood was 125 (Tower Grove Park)
- The mean rate of crimes in one neighborhood was 11.34

### Central West End: Summary Notes

#### 91 total crimes in July 2020

- -10% change compared to July 2019 (101 total crimes)
- 15 crime(s) against persons in July 2020
  - 88% change compared to July 2019 (8 crimes against persons)

#### 671 total crimes in 2020

- 5% change compared to this time in 2019 (641 total crimes)
- 86 crime(s) against persons in 2020
  - 5% change compared to this time in 2019 (82 crimes against persons)

## Central West End: Year to Year Comparison

2019													
Part 1 Crimes	Jan	Feb	Mar	Apr	May	Jun	Jul	Aug	Sep	Oct	Nov	Dec	Total
Aggravated Assault	9	4	10	2	8	13	4	11	3	8	4	11	87
Arson	0	0	1	0	0	0	0	0	0	0	0	0	1
Burgalry	3	5	5	9	13	8	13	18	8	8	10	5	105
Homicide	0	0	0	0	0	0	0	0	0	0	0	0	0
Larceny	45	66	65	65	72	56	75	81	63	90	89	65	832
Motor Vehicle Theft	11	7	3	11	12	9	5	11	9	5	19	9	111
Robbery	5	5	2	6	7	3	4	8	3	8	11	10	72
Total	73	87	86	93	112	89	101	129	86	119	133	100	1,208

2020								
Part 1 Crimes	Jan	Feb	Mar	Apr	May	Jun	Jul	Total
Aggravated Assault	3	5	3	6	8	8	11	44
Arson	0	0	0	0	0	0	0	0
Burgalry	6	4	4	8	7	22	4	55
Homicide	1	0	0	0	1	0	0	2
Larceny	53	53	55	63	76	96	61	457
Motor Vehicle Theft	5	7	10	15	9	14	11	71
Robbery	12	8	5	2	4	7	4	42
Total	80	77	77	94	105	147	91	671

2010

### Central West End: Summary Tables

_	
Day of the Week	Number of Crimes
Sun	10
Mon	14
Tue	8
Wed	12
Thu	24
Fri	11
Sat	12
Total	91

Number of Crimes
11
4
61
11
4
91

Crimes Against Persons	Number of Crimes
FALSE	76
TRUE	15
Total	91

Time of Day	Number of Crimes
Day	79
Night	12
Total	91

### Central West End: Total Crime Map





## Washington University Medical Campus: Summary Notes

#### 5 total crimes in July 2020

- -38% change compared to July 2019 (8 total crimes)
- 2 crime(s) against persons in July 2020
  - Infinite change compared to July 2019 (0 crimes against persons)

#### 53 total crimes in 2020

- -23% change compared to this time in 2019 (69 total crimes)
- 11 crime(s) against persons in 2020
  - 10% change compared to this time in 2019 (10 crimes against persons)

## Washington University Medical Campus: Year to Year Comparison

2019													
Part 1 Crimes	Jan	Feb	Mar	Apr	May	Jun	Jul	Aug	Sep	Oct	Nov	Dec	Total
Aggravated Assault	4	1	1	0	0	2	0	5	3	0	1	0	17
Arson	0	0	0	0	0	0	0	0	0	0	0	0	0
Burgalry	0	0	0	0	0	0	0	1	0	0	0	0	1
Homicide	0	0	0	0	0	0	0	0	0	0	0	0	0
Larceny	7	8	6	9	9	6	8	4	11	6	10	10	94
Motor Vehicle Theft	2	0	1	2	1	0	0	1	2	0	4	2	15
Robbery	0	0	0	1	0	1	0	1	1	1	2	0	7
Total	13	9	8	12	10	9	8	12	17	7	17	12	134

2020								
Part 1 Crimes	Jan	Feb	Mar	Apr	May	Jun	Jul	Total
Aggravated Assault	0	0	2	1	1	0	1	5
Arson	0	0	0	0	0	0	0	0
Burgalry	1	0	0	0	0	0	0	1
Homicide	0	0	0	0	0	0	0	0
Larceny	8	5	5	3	5	9	3	38
Motor Vehicle Theft	0	1	0	1	0	1	0	3
Robbery	1	3	0	0	0	1	1	6
Total	10	9	7	5	6	11	5	53

2020

## Washington University Medical Campus: Summary Tables

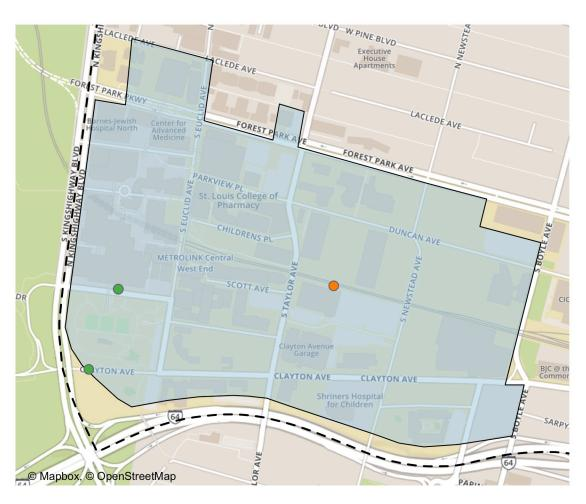
Part 1 Crimes	Number of Crimes
Aggravated Assault	1
Larceny	3
Robbery	1
Total	5

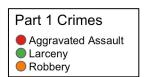
Type of Larceny	Number of Crimes
From Building	1
From Motor Vehicle	1
Motor Vehicle Parts	1
Total	3

Time of Day	Number of Crimes
Day	4
Night	1
Total	5

Monetary Value	Number of Crimes
\$500 - \$24,999	2
Under \$500	1
Total	3


## Washington University Medical Center: Total Crime Map





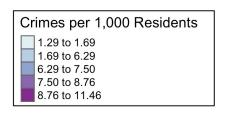
### Cortex: Total Crime Map





### District 5: Crime Rates Map





### District 5: Density Map Explanation

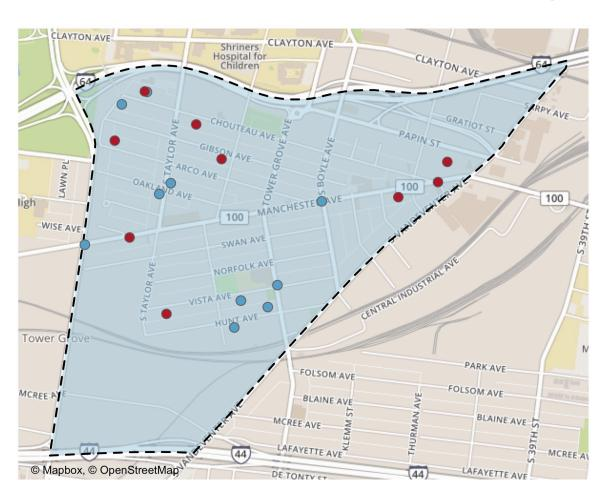
#### There are 15 neighborhoods in District 5

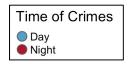
- The minimum number of crimes in one neighborhood was 6 (Kingsway East)
- The maximum number of crimes in one neighborhood was 91 (Central West End)
- The mean number of crimes in one neighborhood was 22.53
- The minimum rate of crimes in one neighborhood was 1.29 (Greater Ville)
- The maximum rate of crimes in one neighborhood was 11.46 (Visitation Park)
- The mean rate of crimes in one neighborhood was 5.97

### Forest Park Southeast: Neighborhood Detail

Appendix 1

## Forest Park Southeast: Time of Crimes Map



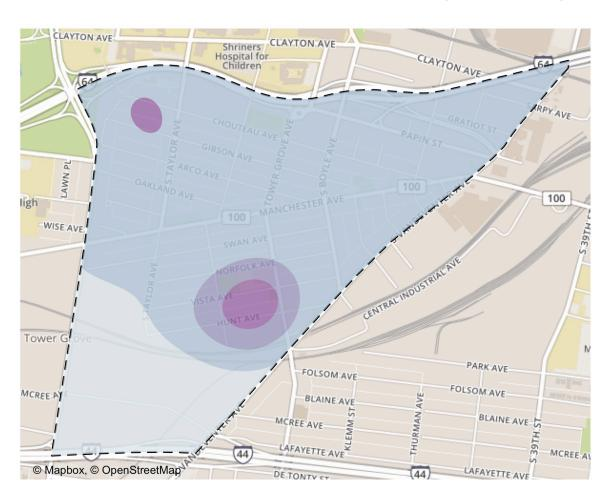



## Forest Park Southeast: Violent Crime Map





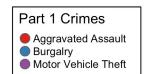
## Forest Park Southeast: Crime Density Map





### Grove Community Improvement District: Total Crime Map





### Forest Park Southeast: Larceny Breakdown

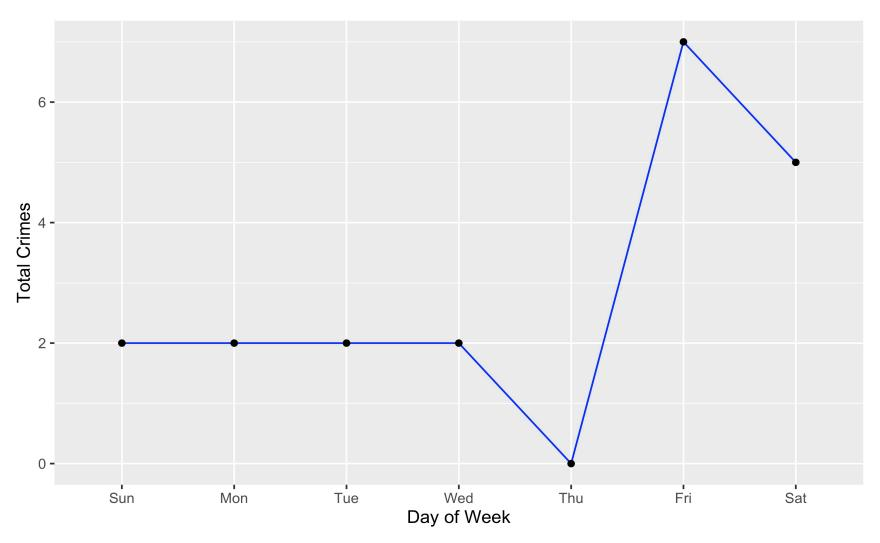
Day of the Week	Number of Crimes
Sun	0
Mon	0
Tue	0
Wed	1
Thu	0
Fri	3
Sat	2
Total	6

Type of Larceny	Number of Crimes
From Motor Vehicle	4
Motor Vehicle Parts	2
Total	6

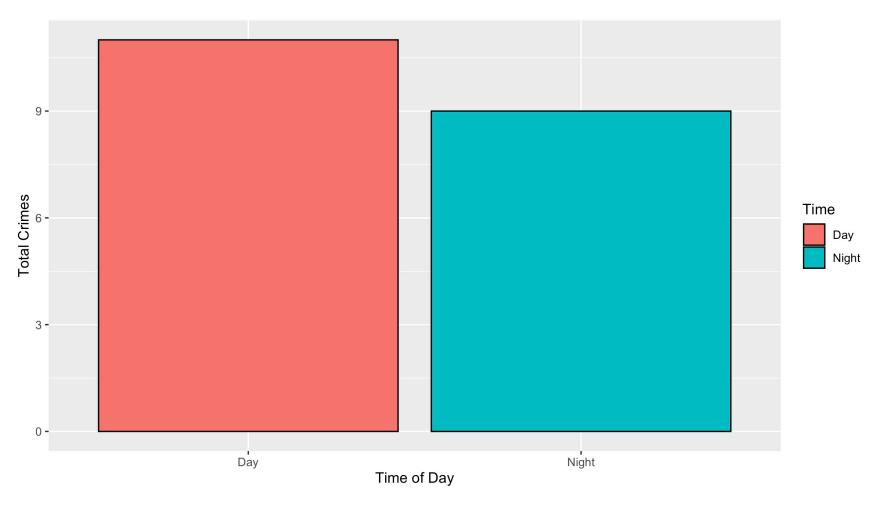
Time of Day	Number of Crimes
Day	3
Night	3
Total	6

Monetary	Number of Crimes
Under \$500	6
Total	6

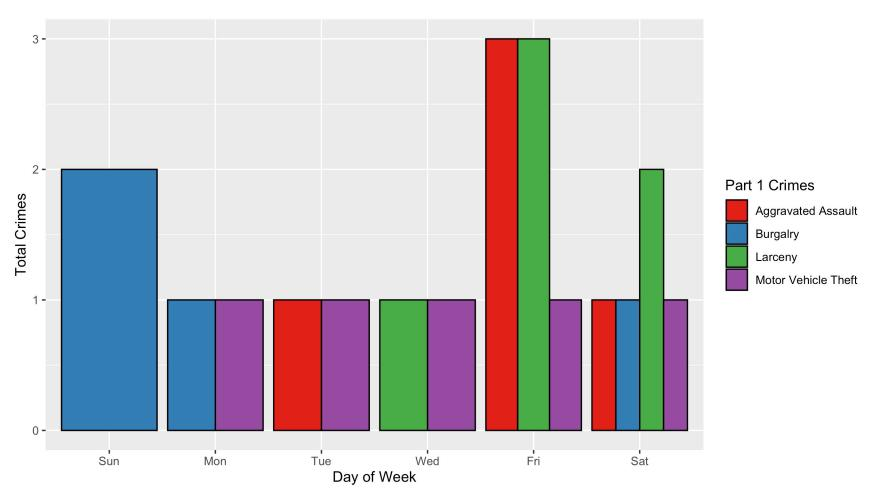
## Forest Park Southeast: Total Crimes by Days of the Week



## Forest Park Southeast: Crimes by Time of Day



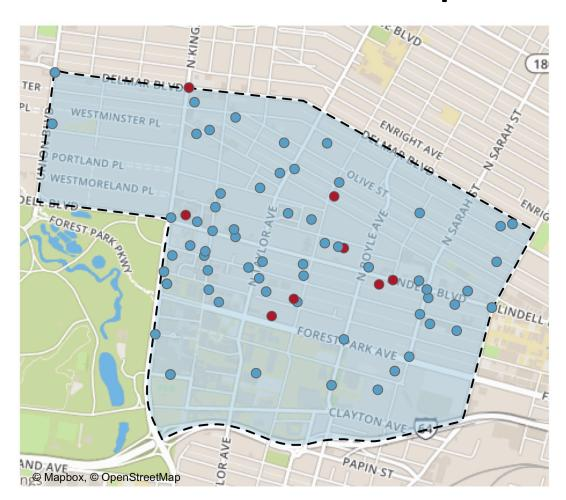
## Forest Park Southeast: Crimes by Day & Category

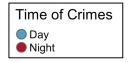


### Central West End: Neighborhood Detail

Appendix 2

# Central West End: Time of Crime Map



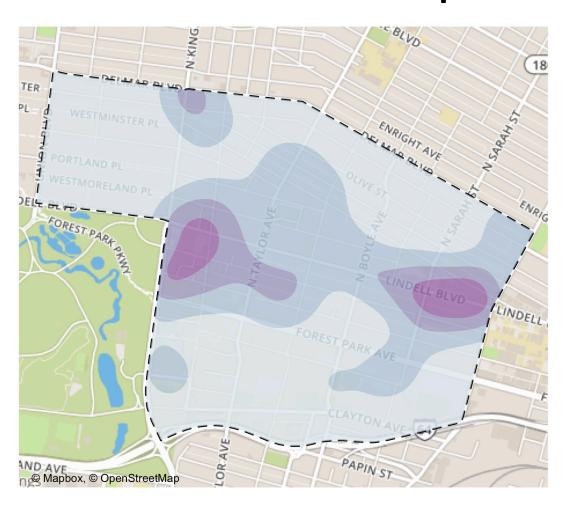



## Central West End: Violent Crime Map





## Central West End: Crime Density Map





#### Central West End: Larceny Breakdown

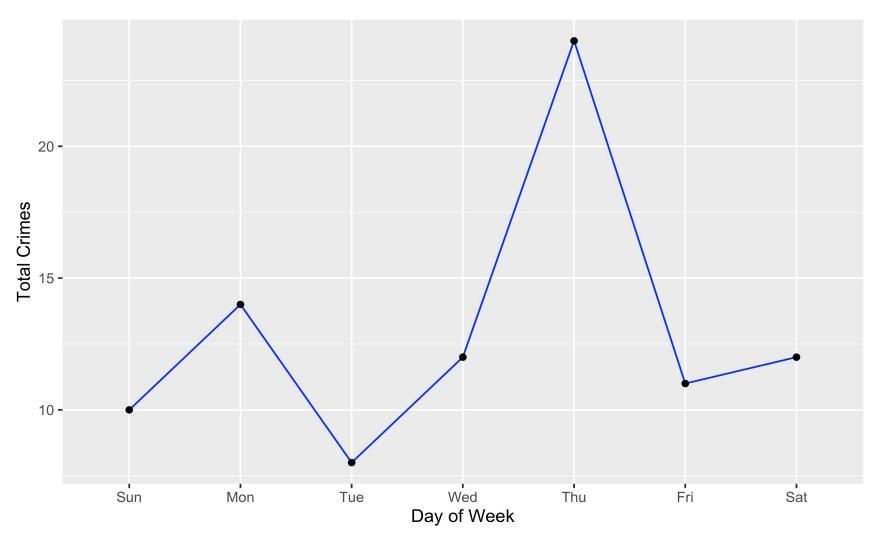
Day of the Week	Number of Crimes
Sun	6
Mon	10
Tue	5
Wed	7
Thu	16
Fri	8
Sat	9
Total	61

Type of Larceny	Number of Crimes
All Other	1
Bicycle	3
From Building	6
From Motor Vehicle	26
Motor Vehicle Parts	18
Purse Snatching	1
Shoplifting	6
Total	61

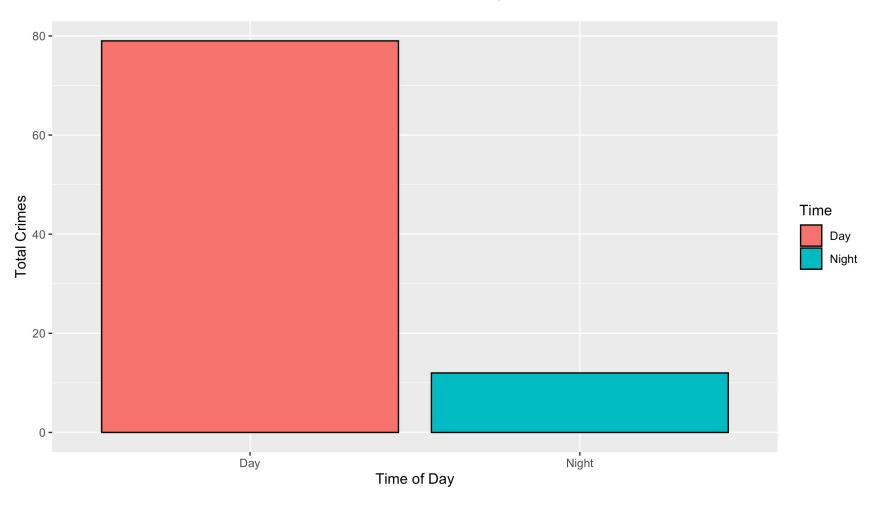
Time of Day	Number of Crimes
Day	55
Night	6
Total	61

Monetary Value	Number of Crimes
\$500 - \$24,999	17
Under \$500	44
Total	61

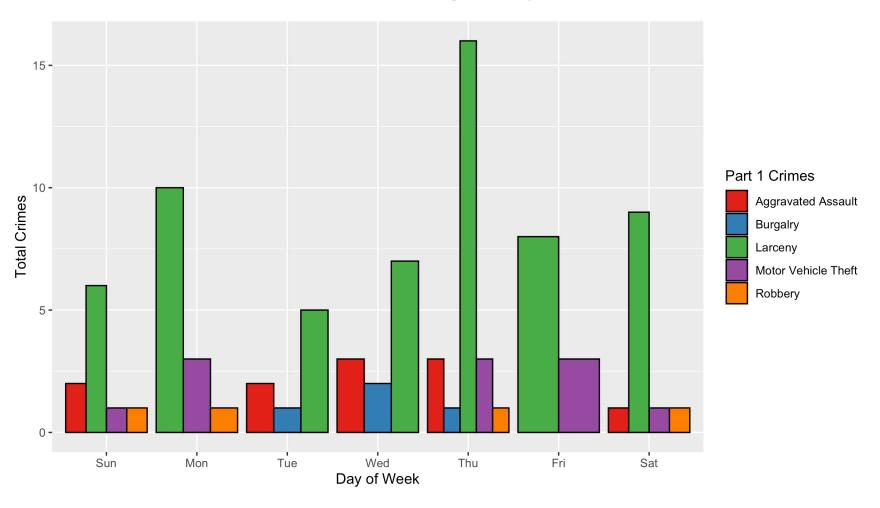
# Central West End: Total Crimes by Days of the Week



## Central West End: Crimes by Time of Day



## Central West End: Crimes by Day & Category



#### FOREST PARK SOUTH EAST CRIME REPORT

**CN** 20-031318

**Incident** Property Damage 2nd degree and UUW Discharging

**Location** Chouteau at Manchester

Neighborhood FPSE
Date 7/17/2020
Time 1:56

Suspect black female

Summary

The 2 victims followed a subject from Attitudes Bar to above location after a brick damaged one victim's vehicle.

Whilst enroute, the other victim's vehicle was fired upon and sustained damage. No injuries were reported.

**CN** 20-031525

**Incident** Theft of Firearm

**Location** 45XX Arco

NeighborhoodFPSEDate7/18/2020TimeNOT LISTED

Suspect unknown

Summary

The victim reported his Glock 9mm pistol was stolen from the center console of his family member's vehicle. Manner

of entry undetermined as no visable damage was evident.

**CN** 20-031539

**Incident** Theft of firearm **Location** 44XX Gibson

**Neighborhood** FPSE

 Date
 7/18/2020

 Time
 00:01 to 09:00

 Suspect
 unknown

Suspect unknown

**Summary** The victim discovered her torquise colored Glock 9mm stolen from within her vehicle. No witnesses were located.

CN 20-031554
Incident Stolen Vehicle
Location 45XX Chouteau

**Neighborhood** FPSE

Date 7/18/2020
Time NOT LISTED

Suspect unknown

Summary

The victim reported parking his vehicle at this address only to return to it on this date and discovered it stolen. On

7/27/2020, the vehicle was recovered and returned to the owner.

CN 20-032042

**Incident** Stealing of Motor Vehicle

**Location** 10XX S Taylor

**Neighborhood** FPSE

**Date** 7/20 to 7/21/2020

Time Unknown Suspect unknown

Summary

The victim reported his vehicle stolen from in front of the mentioned address. It was recovered on 7/27 with all of the tires

missing.

CN 20-032229

**Incident** Stealing of Motor Vehicle

**Location** 44XX Vista **Neighborhood** FPSE

Date 7/22/2020

**Time** 01:00 to 07:00

Suspect unknown

Summary

The victim reported parking her vehicle at the above location finding later it had been stolen. On 8/3, The Jefferson County

Sheriff's Department recovered the auto.

**CN** 20-032676

Incident UUW Flourishing

**Location** 44XX Vista

**Neighborhood** FPSE

**Date** 7/24/2020 **Time** 18:30 to 18:50

Suspect Black male WANTED

Summary

The victims stated the they were attending a memorial service when the suspect appeared and pointed a firearm at both. The

suspect fled shortly after and was placed wanted for the indicated charge.

CN 20-032728

**Incident** Tampering with Vehicle and Misdemeanor Theft

**Location** 44XX Chouteau

Neighborhood FPSE

**Date** 7/25/2020 **Time** 01:08 to 01:18

Suspect Black male ARRESTED

Summary

The above arrested suspect was observed in the victim's vehicle prior to being apprehended. Video surveillance footage assisted

in identifying the suspect.

CN 20-032853

Incident Stealing Felony and Stealing Misdemeanor

**Location** 43XX Hunt

**Neighborhood** FPSE

**Date** 7/25/2020

**Time** 17:45 to 18:00

Suspect unknown

The victim stated whilst working on the property at the indicated address he heard a vehicle door slam shut and observed a small

Summary black vehicle drive off. The victim stated his wallet, containg his employers credit cards were stolen from within the unlocked

vehicle.

CN 20-032887

Incident UUW Flourishing
Location 45XX Chouteau

Neighborhood FPSE

**Date** 7/25/2020 **Time** 23:55

Suspect undetermined

Suumary

The victim stated an "ex boyfriend" drove past her residence several times and produced a handgun which he pointed at her. The

victim only provided incomplete information relative to the suspect. No injuries were reported.

CN 20-032973

**Incident** Assault 4th Degree

**Location** 42XX Swan

Neighborhood FPSE

Date 7/25/to 7/26/2020 Time 23:00 to 12:26

Suspect Black female WANTED

Summary

The victim stated she was hosting a pool party when her coisin, the above mentioned suspect, punched her numerous times in

the head. The victim refused EMS and the suspect was placed wanted.

CN 20-033220

**Incident** Destruction of Private Property

**Location** 41XX Manchester

Neighborhood FPSE

Date 7/27/2020(report date) unknown occurrence date

Time unknown Suspect unknown

Summary

JARUBA Corp, Tower Tattoo and The Atomic Cowboy were spray painted by what surveillance footage shows as 3 black males.

The Court Between Botton B

The South Patrol Detective Bureau is conducting the investigation.

CN 20-033288

Incident Property Damage 2nd Degree

**Location** 45XX McRee

**Neighborhood** FPSE

 Date
 7/27 to 7/28/2020

 Time
 15:30 to 05:47

Suspect unknown

**Summary** Fred Luth & Sons reported damage to a security fence.

**CN** 20-033307

Incident Engaging in Nuisance

**Location** 45XX Oakland

**Neighborhood** FPSE

Date 7/28/2020(report date) 7/7/2020 occurance date

Time 11:20 to 11:30

Suspect Black male CITED

Summary

The above Defendant was cited for the indicated charge stemming from an earlier involvement at this location which is currently

under a Cease and Desist order issued by the City of St Louis city Counselor's Office.

CN 20-033745

Incident Property Damage 1st Degree

**Location** 43XX Swan

**Neighborhood** FPSE

 Date
 7/30/2020

 Time
 20:00 to 20:02

 Suspect
 unknown

Summary

The victim reported hearing several gun shots near his residence. Moments later he inspected his vehicle and found damage to

the door. The Evidence Technician Unit (ETU) was advised for the possibility of securing ballistic evidence.

CN 20-034061

Incident Property Damage 2nd Degree

**Location** 40XX Chouteau

Neighborhood FPSE
Date 8/1/2020
Time 21:30

Suspect 3 black males nothing further

Summary

A witness was alerted to the above crime by the sound of glass breaking. Upon looking in the direction of the noise, the witness

observed 3 black males breaking out the victim's vehicle window. The victim was notified as to the damage.

CN 20-034394
Incident Petty Larceny
Location 4139 Manchester

Neighborhood FPSE
Date 8/3/2020
Time 18:00 to 18:30
Suspect White female

Summary

The reporting party stated a white female, in her 60's, received a hair treatment and refused to pay after arguing over the request

to wear a face mask.

CN 20-034464

**Incident** Burglary 2nd Degree

**Location** 44XX Swan

Neighborhood FPSE

Date 8/3/2020 to 8/4/2020

Time unknown Suspect unknown

Summary

The person discoving the crime reported a basement window had been broken in and about \$1,700.00 worth of power tools had

been stolen from within. ETU was contacted to process the scene for evidence.

CN 20-034739

Incident Property Damage 2nd Degree & UUW Discharging Firearm

**Location** S Newstead and Vista

Neighborhood FPSE 8/5/2020

Time 17:30 to 17:32

Suspect unknown

Officers responded to the area for numerous calls for "shots fired". There they spoke to a witness who saw a black SUV and a

**Summary** black sedan, nothing further, drive past each other when the shots occurred. Ballistic evidence was located and seized at the

scene. A victim's vehicle was struck by fired shots.

**CN** 20-034742

Incident Property Damage 1st Degree

**Location** 43XX Gibson

Neighborhood FPSE

Summary

**Date** 8/5/2020

Time 16:30 to 16:35

Suspect Black female WANTED

The above suspect responded to the victim's address to obtain money for a cancelled Air "B & B' arrangement. When directed to

contact the company for the refund, the suspect became enraged and threw a rock into the glass window shattering same. The

suspect is currently wanted for this crime.